BHARATPUR AIRPORT



Brief Description

Bharatpur Airport is situated at Bharatpur Metropolitan Municipality of Chitwan District, Bagmati Province. The airport is a fast growing domestic airport in terms of aircrafts and passengers' movement. From the tourism point of view, this airport serves as a gateway of Chitwan National Park.

General Information

Name	BHARATPUR
Location Indicator	VNBP
IATA Code	BHR
Aerodrome Reference Code	2C
Aerodrome Reference Point	274041 N/0842546 E
Province/District	Bagmati /Chitwan
Distance and Direction from City	Amidst City South East
Elevation	207 m./679 ft.
Contact	Off: 977-56526573
	Tower: 977-56520254
	Fax: 977-56526935
	AFS: VNBPYDYX
	E-mail: bharatpur_cao@caanepal.gov.np

Operation Hours	16th Feb to 15th Nov	0600LT-1845LT	
	16 th Nov to 15 th Feb	0630LT-1800LT	
Status	Operational		
Year of Start of Operation	05 March, 1961		
Serviceability	All Weather		
Land	Approx 100524 m ² (62 Bighas)		
Re-fueling Facility	Not Available		
Service	Control Service		
Type of Traffic Permitted	Visual Flight Rules (VFR)		
Type of Aircraft	ATR42, JS41, B190, D228, DHC6, L410, Y12		
Schedule Operating Airlines	Buddha Air, Yeti Airlines		
Schedule Connectivity	Kathmandu, Pokhara		
RFF	Available		

Infrastructure Condition

Airside

Runway	Type of Surface	Bituminous Paved (Asphalt Concrete)	
	Runway Dimension	1200 m x 30 m	
	Runway Designation	15/33	
Parking Capacity	Four ATR42 Types		
Size of Apron	8360 sq.m.		
Apron Type	Asphalt Concrete / Concrete		

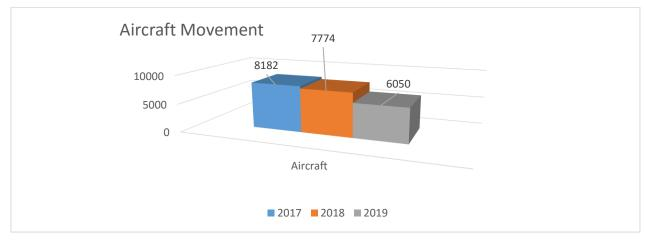
Passenger Facilities

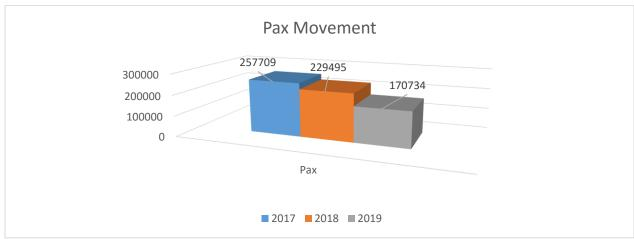
Hotels	Yes (city area)
Restaurants	Yes
Transportations	Yes
Banks/ATMs	No
Internet Facility	Wi-Fi
Cable TV	Yes
Baggage Trolley	Yes

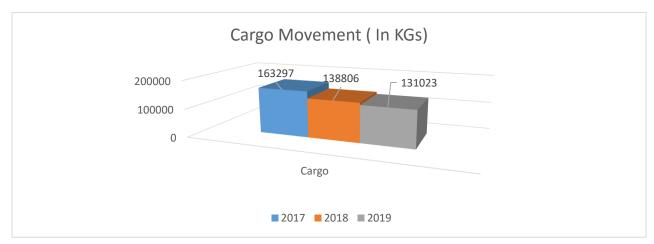
Airport Facilities

Console	Two Men Position Tower Console with Associated Equipment and Accessories				
Communication, Navigation & Surveillance Systems					
	Communication	HF SSB, VHF, Hot Line			
	Navigation	NDB			
Security and	Security and Facilitations				
	X-Ray	Hold Baggage			
	Metal Detector	Walk Through, Hand Held			
	CCTV Surveillance System	Yes			
	UHF Band Communication System	Yes			
	FIDS	Yes			
Meteorologi	ical Services	Tower Observation			
Electro-Med	Electro-Mechanical Facilities				
	Supply Condition	3 Phase Dedicated Supply			
	Approach Light	No			
	Runway End Light	RWY 15			
	Runway Threshold Identification Light	RWY 33			
	PAPI/APAPI Light	No			
	Stand -by-supply	Solar/Invertor, Generator			
	Air Conditioner	Portable			
Rescue and	Fire Fighting Services	Yes			

Bharatpur Flight Movement Comparison 2017-2019







Profile Edited on: 1st Oct, 2020